## **BOUNDARY MAP**

## SPECIAL PUBLIC SAFETY TAX AREA ZONE 41 (LENWOOD HOSPITALITY CENTER, LLC) CITY OF DESERT HOT SPRINGS

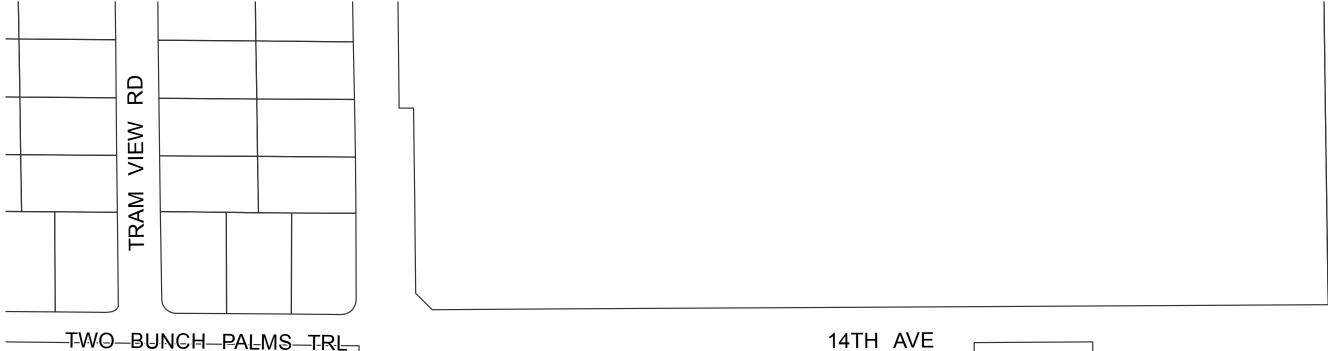
LEGEND

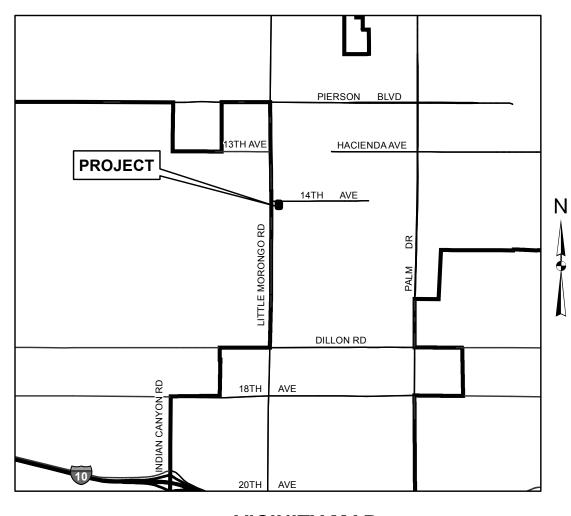
ZONE 41 BOUNDARY

PARCEL LINES


XXX-XXX ASSESSOR PARCEL NUMBER

COUNTY OF RIVERSIDE, STATE OF CALIFORNIA N<sup>2</sup>of NW<sup>4</sup>, SEC. 1, T.3S., R.4E.





VICINITY MAP
NOT TO SCALE



THIS BOUNDARY MAP CORRECTLY SHOWS THE BOUNDARIES OF ZONE 41 (LENWOOD HOSPITALITY CENTER, LLC). FOR DETAILS CONCERNING THE LINES AND DIMENSIONS OF LOTS OR PARCELS REFER TO THE COUNTY ASSESSOR'S MAPS FOR FISCAL YEAR 2018-2019.



M:\GIS-Assessment\DHS\PTAX2\_Z41\_Boundary.mxd