

CITY OF DESERT HOT SPRINGS REGULAR MEETING OF THE PUBLIC SAFETY COMMISSION

AGENDA

NOVEMBER 8, 2018 6:00 PM

CITY COUNCIL CHAMBERS CARL MAY COMMUNITY CENTER 11711 West Drive, Desert Hot Springs, California

CALL TO ORDER

ROLL CALL

PLEDGE OF ALLEGIANCE

APPROVAL OF THE AGENDA

MINUTES

Public Safety Commission Regular Meeting Minutes October 11, 2018. Recommendation: Approve Minutes as Submitted; or Corrected.

PUBLIC COMMENTS

At this time, pursuant to State law, any person may comment on an item, which is NOT on the agenda. PLEASE STATE YOUR NAME FOR THE RECORD.

Comments are limited to the first ten (10) speakers at three (3) minutes per speaker. All comments are to be directed to the Public Safety Commission and shall be devoid of any personal attacks. Members of the public are expected to maintain a professional, courteous decorum during public comments.

PRESENTATIONS

- 1. TRAFFIC IMPROVEMENTS

 Daniel Porras, Community Development Director
- 2. FBI NATIONAL ACADEMY
 Gustavo Paiz, Police Commander

OLD BUSINESS:

NEW BUSINESS:

3. SHOOTING IN LOST HEADS CANYON

ADMINISTRATIVE REPORTS:

- 4. Public Safety Cadet Liaison Monthly Report Public Safety Cadet Liaison
- 5. Animal Control Monthly Report

 Animal Care and Control Supervisor, Stephanie Gutierrez
- 6. Fire Department Monthly Report Fire Chief, Eddy Moore
- 7. Police Department Monthly Report Chief of Police, Dale Mondary

CHAIRMAN, VICE-CHAIR, AND COMMISSIONER REPORTS

ADJOURN REGULAR MEETING

NOTICES

Title 2

In an effort to comply with the requirements of Title 2 of the Americans With Disabilities Act of 1990, the City of Desert Hot Springs requires that any person in need of any type of special equipment, assistance, or accommodation(s) in order to communicate at a City public meeting, must inform the City Clerk/Agency Secretary a minimum of 72 hours prior to the scheduled meeting to enable the City to make reasonable arrangements.

SB 343

In accordance with California Government Code Section 54957.5, any writing or document that is a public record, relates to an open session agenda item, and is distributed less than 72 hours prior to a regular meeting will be made available for public inspection in the Community Development Department at City Hall during normal business hours at 65950 Pierson Boulevard, Desert Hot Springs, CA 92240.

If, however, the document or writing is not distributed until the regular meeting to which it relates, then the document or writing will be made available to the public at the location of the meeting, as listed on this agenda at 11711 West Drive, Desert Hot Springs, CA 92240.

DECLARATION OF POSTING

I, Klarrisa Vera, Administrative Assistant to the Chief of Police, certify that the agenda was posted on November 5, 2018, not less than 72 hours prior to the meeting.

/s/ Klarrisa Vera, Administrative Assistant to the Chief of Police



CITY OF DESERT HOT SPRINGS REGULAR MEETING OF THE PUBLIC SAFETY COMMISSION

DRAFT ACTION MINUTES

OCTOBER 11, 2018 6:00 PM

CITY COUNCIL CHAMBERS CARL MAY COMMUNITY CENTER 11711 West Drive, Desert Hot Springs, California

CALL TO ORDER

Chair Meyer called the meeting to order at 6:00 P.M.

ROLL CALL

Commissioners Present: Duarte, Eastman, Lozano, Mayrhofen, Meyer

PLEDGE OF ALLEGIANCE

Commissioner Duarte led the Pledge of Allegiance.

APPROVAL OF THE AGENDA

<u>Action</u>: Duarte moved to approve the October 11, 2018 Regular Meeting Agenda, motion seconded by Eastman, motion carried 5/0 by the following vote:

Vote: AYES: 5 - Eastman, Meyer, Lozano, Duarte, Mayrhofen

Passed NOES: 0 - (None)

MINUTES

Public Safety Commission Regular Meeting Minutes September 13, 2018 Recommendation: Approve Minutes as Submitted; or Corrected.

<u>Action</u>: Eastman moved to approve the September 13, 2018 Regular Meeting Minutes, motion seconded by Lozano, motion carried 5/0 by the following vote:

Vote: AYES: 5 - Eastman, Meyer, Lozano, Duarte, Mayrhofen

Passed NOES: 0 - (None)

NEW BUSINESS:

1. Public Safety Commission Attend City Council Meetings

Commissioner Duarte and Commissioner Lozano

Action: Lozano moved to approve rotating Commissioners to attend City Council Meetings on the third Tuesday of each month. Only to discuss what was on the agenda from the last Public Safety Meeting, motion seconded by Mayrhofen, motion carried 5/0 by the following vote:

Vote: AYES: 5 - Eastman, Meyer, Lozano, Duarte, Mayrhofen

Passed NOES: 0 - (None)

ADMINISTRATIVE REPORTS:

2. Public Safety Cadet Liaison Monthly Report

Public Safety Cadet Liaison

Public Safety Cadet Liaison was not present. No report was given.

3. Animal Control Monthly Report

Animal Care and Control Supervisor, Stephanie Gutierrez

Stephanie Gutierrez, Animal Care and Control Supervisor, gave the monthly report and responded to questions.

4. Fire Department Monthly Report

Fire Chief, Eddy Moore

Fire Department representative was not present. No report was given.

5. Code Enforcement Monthly Report

Community Preservation Supervisor, Christina Archuleta

Code Enforcement representative was not present. No report was given.

6. Police Department Monthly Report

Deputy Chief, Jim Henson

Deputy Chief Henson gave the monthly report and responded to questions.

CHAIRMAN, VICE-CHAIR, AND COMMISSIONER REPORTS

The Chair, Vice-Chair, and Commissioners gave their reports.

ADJOURN REGULAR MEETING

Chair Meyer adjourned the meeting at 7:40 P.M.

October

From October 1 through October 31, 2018 the Animal Care and Control Center has taken in 86 animals.

Return to owners 31

Sent to rescues 39

Sent to Coachella Valley Animal Campus 4

Deceased on arrival 8

Euthanized due to non-treatable medical conditions 3

Licenses 76

Intake Detail Report

		•									
Print Date	Thursday, Nov	ember 1, 2018			Intake StartDate	10/	1/2018 12:00 /	AM	Jurisdiction		All
					Intake EndDate	10/3	1/2018 11:59	PM	injury Cause		All
					Intake Type			Alt	PreAltered		All
					Intake SubType			AII	Site Name		All
					Species			All	Age Group		·
								1	rigo Oroup		All
					DOA		•	All	Animal Tag Typ	е	All
					Intake Status		Complet	ted			•
Animat#	Animal Name	<u>Species</u>	Breed	Age	<u>Gender</u>	Color	<u>PreAltered</u>	l In	takeDate	Intoko Tura	nm
ARN	Tag type	Size	Langetton (Out)				1.131.1111/193	20	MANAMAN	<u>Intake Type</u>	<u>PetiD</u>
		<u> </u>	Location / Sublocation	Altered	i <u>Danger</u>	<u>Danger Reason</u>	<u>s/N</u>	B	¥	Subtype	DOA
Seized / 0	Custody						Total Int	ako	ei 27	Total Union	. A
Stray		•				•	i Otal III	unc	3. <i>L</i> I	Total Unique	Animais: 27
_							Total Inta	ake	s: 58	Total Unique	Animals: 58
Wildlife I	n				•		Total Int	ake	s: 1	Total Unique	Animals: 1

Total Count:

Outcome Summary Report

Print Dale	Thursday, November 1, 2018	Outcome StartDate	10/1/2018 12:00 AM	Outcome Type	All
		Outcome EndDate	10/31/2018 11:59 PM	Outcome SubType	Ali
		Species	Ali	Jurisdiction	Ali
		Age Group	All	TransferOut Reason	All
		Site	Alf	Outcome Status	Completed
Animal#	Name Species	Images Duned		·	

Anima#	<u>Name</u>	Species	Primary Breed	Age	Sex	Alter	Outcome Type	Outcome SubType	Outcome By	Recorded By	
ARN# Second	Secondary	Breed	<u>Danger</u>	Danger Reason		1	Jurisdiction	TransferOut Reason	Outcome Date/Tim	tcome Date/Time	
DOA						Total Outcom	es: 8	Total Unique Animals: 8			
Euthanasia				. T		Total Outcomes: 3		Total Unique Animals: 3 Total Unique Animals: 31			
Return to Owner/Guardian					Total Outcom	es: 31					
Transfer	Out						Total Outcom	es: 43	Total Unique		
Total Co	unt:					•				3	

4 to CVAC 39 to rescue See attached

Outcome Summary Report

Print Date

Thursday, November 1, 2018

Outcome StartDate 10/1/2018 12:00 AM Outcome Type **Transfer Out** Outcome EndDate 10/31/2018 11:59 PM Outcome SubType Coachella Valley Animal Campus **Species** Jurisdiction All ΑII Age Group ΑII TransferOut Reason Ali Site All **Outcome Status** Completed

Animat#	Name	Species	Primary Breed	Age	Sex	Alter	Outcome Type	Outcome SubType	Outcome By	Recorded By
ARN#	Secondary		<u>Danger</u>	Dange	Reason		Jurisdiction	TransferOut Reason	Outcome Date/Time	
		nimal Camp	us		•		Total Outcom	nes: 4	Total Unique Ar	nimals; 4
Total Co	unt:						· · · · · · · · · · · · · · · · · · ·	· · · · · ·		

Outcome Summary Report

Print Date

Thursday, November 1, 2018

Outcome StartDate	10/1/2018 12:00 AM	Outcome Type	Transfer Out
Outcome EndDate	10/31/2018 11:59 PM	Outcome SubType	Rescue
Species	All	Jurisdiction	All
Age Group	All	TransferOut Reason	All
Site	Ali	Outcome Status	Completed

Animal#	<u>Name</u>	Species	Primary Breed	Age	Sex	Alter	Outcome Type	Outcome SubType	Outcome By	Recorded By
ARN#	Secondary —	Breed	Danger	Danger	Reason		Jurisdiction	TransferOut Reason	Outcome Date/Time	
Rescue							Total Outcom	nes: 39	Total Unique An	imals: 39
Total Co	unt:				•					

License Express

Print Date	Thursday, November 1, 2018	License Issuer	Desert Hot Springs Animal Care and Control	Based On	Issued Date
		License Type	All	Based On Status	N/A
		Species	All	Based On From	10/1/2018 12:00:00 AM
		License Reseller	All	Based On To	10/31/2018 11:59:00 PM
		· License Length		Zip Code	
		Site	All		
			,		

		Total Licenses: 76		Unique /	Animals: 76				
Current	Total Licenses: 76			Unique Animals: 76					
Animal Number	ARN	Animal Name	DOB	Species	Primary / Secondary Breed		Color	Altered / Gender	
License Site		Expire Date	Renewal Yes/No	Lifetime	Rables Vaccination	Vaccination Date	License Price Revaccination Date	<u>Late Fee</u> <u>Provider</u>	
License Number	License Status	Status Date/Time	License Type		License Issuer	License Reseller	License Detec	1 =	

Crime Analysis Results

DateRange: 10/01/2018 To 10/31/2018

TimeRange: (None)

SearchCriteria: Event Types: A/C | Animal Call,

Addresses: (None)

Offense / MO	Case # / Event #	Datetime Occurred	Address
A/C	1810C-1125	10/05/2018 16:01	Palm Dr_AND_20th Av
A/C	1810C-4149	10/18/2018 13:12	66032 7th St
A/C	1810D-0061	10/01/2018 09:48	Animal Control, 65810 Hacienda Av
A/C	1810D-0071	10/01/2018 10:17	DHS City Yards, 65810 Hacienda Av
A/C	1810D-0105	10/01/2018 12:54	Dhs City,
A/C	1810D-0161	10/01/2018 16:27	Dhs Corsini Elementary, 68750 Hacienda Av
A/C	1810D-0172	10/01/2018 16:59	13384 Mountain Top Ct
A/C	1810D-0365	10/02/2018 12:29	8431 Mount Whitney Av
A/C	1810D-0616	10/03/2018 09:54	Hacienda Av_AND_Mesquite Av
A/C	1810D-0697	10/03/2018 15:03	13604 Inaja St
A/C	1810D-0721	10/03/2018 17:09	66714 Hacienda Av
A/C	1810D-0865	10/04/2018 10:43	66165 Estrella Av
A/C	1810D-0891	10/04/2018 13:08	66650 Hacienda Av
A/C	1810D-0896	10/04/2018 13:56	DHS Stater Brothers, 13200 Palm Dr
A/C	1810D-0905	10/04/2018 15:09	66300 6th St
A/C	1810D-0918	10/04/2018 15:56	66714 Hacienda Av
A/C	1810D-0996	10/04/2018 22:46	67910 Alexandria Ct
A/C	1810D-1061	10/05/2018 10:17	DHS Willow Crest Apt Complex, 65568 Acoma Av 203
A/C	1810D-1117	10/05/2018 14:56	DHS Bella Vista Elementary, 65750 Avenida Jalisco
A/C	1810D-1291	10/06/2018 10:39	DHS Vista Montana MHP, 15300 Palm Dr
A/C	1810D-1292	10/06/2018 10:40	Palm Dr_AND_20th Av
A/C	1810D-1316	10/06/2018 14:48	66635 Acoma Av
A/C	1810D-1320	10/06/2018 15:32	Palm Dr_AND_Ironwood Dr
A/C	1810D-1326	10/06/2018 16:06	DHS City Yards, 65810 Hacienda Av
A/C	1810D-1332	10/06/2018 16:51	DHS Stater Brothers, 13200 Palm Dr
A/C	1810D-1388	10/06/2018 22:14	65881 5th St
A/C	1810D-1398	10/06/2018 22:59	3rd St_AND_Cactus Dr
A/C	1810D-1492	10/07/2018 12:54	DHS City Yards, 65810 Hacienda Av
A/C	1810D-1493	10/07/2018 12:55	65394 Avenida Dorado
A/C	1810D-1530	10/07/2018 16:37	DHS City Yards, 65810 Hacienda Av
A/C	1810D-1707	10/08/2018 11:14	13405 El Cajon Dr
A/C	1810D-1709	10/08/2018 11:31	66173 2nd St
A/C	1810D-1780	10/08/2018 15:59	65584 Flora Av
A/C	1810D-1790	10/08/2018 16:29	Dhs Palm Drive Estates Trailer Park, 15687 Palm Dr
A/C	1810D-1953	10/09/2018 09:07	Dhs Palm Drive Estates Trailer Park, 15687 Palm Dr
A/C	1810D-1961	10/09/2018 09:30	13635 Mark Dr A
A/C	1810D-1966	10/09/2018 09:35	Palm Dr_AND_Camino Aventura
A/C	1810D-1975	10/09/2018 10:33	13039 Santa Ysabel Dr
A/C	1810D-2002	10/09/2018 11:42	Hacienda Av_AND_West Dr
A/C	1810D-2004	10/09/2018 11:50	Dhs Country View House, 9591 Palm Dr 2
A/C	1810D-2061	10/09/2018 15:34	Ocotillo Rd_AND_Flora Av
A/C	1810D-2065	10/09/2018 15:49	Desert Hot Springs, 68700 Avenida Lalo Guerrero O

Offense / MO	Case # / Event #	Datetime Occurred	Address
A/C	1810D-2066	10/09/2018 15:56	DHS City Yards, 65810 Hacienda Av
A/C	1810D-2074	10/09/2018 16:21	65854 Flora Av
A/C	1810D-2090	10/09/2018 18:07	13677 Caliente Dr
A/C	1810D-2209	10/10/2018 07:55	66351 1st St 1
A/C	1810D-2219	10/10/2018 09:23	65394 Avenida Dorado
A/C	1810D-2236	10/10/2018 10:21	13677 Caliente Dr A
A/C	1810D-2248	10/10/2018 10:59	66230 Buena Vista Av
A/C	1810D-2304	10/10/2018 15:53	Dhs Animal Clinic, 13120 Palm Dr
A/C	1810D-2320	10/10/2018 17:36	DHS City Yards, 65810 Hacienda Av
A/C	1810D-2326	10/10/2018 17:56	Cahuilla Av_AND_Cactus Dr
A/C	1810D-2423	10/11/2018 07:34	68160 Calle Blanco
A/C	1810D-2443	10/11/2018 09:03	66050 Cahuilla Av
A/C	1810D-2456	10/11/2018 10:02	Palm Dr_SOF_Dillon Rd
A/C	1810D-2461	10/11/2018 10:15	65935 Acoma Av
A/C	1810D-2495	10/11/2018 13:53	66541 Yucca Dr
A/C	1810D-2597	10/11/2018 23:14	16105 Carol Dr
A/C	1810D-2648	10/12/2018 09:03	68717 Prospect Wy
A/C	1810D-2712	10/12/2018 15:17	Palm Dr_AND_20th Av
A/C	1810D-2718	10/12/2018 15:48	13530 West Dr
A/C	1810D-2917	10/13/2018 08:24	11625 Ambrosio Dr
A/C	1810D-2927	10/13/2018 09:00	66784 Estrella Av
A/C	1810D-2949	10/13/2018 10:33	DHS City Yards, 65810 Hacienda Av
A/C	1810D-2956	10/13/2018 11:26	10808 San Pablo Rd
A/C	1810D-2985	10/13/2018 14:53	66359 Desert View Av
A/C	1810D-3015	10/13/2018 17:31	Dhs Palm Drive Trailer Park, 14881 Palm Dr
A/C	1810D-3018	10/13/2018 18:09	13677 Caliente Dr
A/C	1810D-3136	10/14/2018 09:26	Palm Dr_AND_Paul Rd
A/C	1810D-3220	10/14/2018 16:56	The state of the s
A/C	1810D-3227	10/14/2018 17:12	66125 Cahuilla Av
A/C	1810D-3354		13222 El Cajon Dr
Δ /C	1810D-3404	10/15/2018 11:12	DHS City Yards, 65810 Hacienda Av
A/C	1810D-3428	10/15/2018 13:25	Palm Dr_AND_20th Av
A/C	1810D-3431	10/15/2018 13:37	Dhs Post Office, 66311 Two Bunch Palms Tr
A/C	1810D-3435	10/15/2018 13:45	62616 N Starcross Dr
A/C	1810D-3463	10/15/2018 16:18	66032 7th St
A/C	1810D-3625	10/16/2018 10:13	DHS City Yards, 65810 Hacienda Av
A/C	1810D-3653	10/16/2018 11:34	
A/C	1810D-3811	10/17/2018 07:46	McCallum Wy AND Walden Wy
A 10	1810D-3832	10/17/2018 08:56	66164 Desert View Av
A/C	1810D-3860	10/17/2018 10:22	65946 Cahuilla Av
A/C	1810D-3869	10/17/2018 11:07	65904 Desert View Av
A/C	1810D-3906	10/17/2018 15:12	and the control of th
A/C	1810D-3937	10/17/2018 17:09	DHS City Yards, 65810 Hacienda Av
A/C	1810D-4083	10/18/2018 09:20	66679 Estrella Av
Δ/C	1810D-4089	10/18/2018 09:39	DHS City Yards, 65810 Hacienda Av
A/C	1810D-4111	10/18/2018 11:00	65394 Avenida Dorado
A/C	1810D-4196	10/18/2018 15:43	66945 Yucca Dr
A/C	1810D-4202	10/18/2018 16:37	· · · · · · · · · · · · · · · · · · ·
			ITEM 5

Crime Analysis Results

A/C	1810D-4356 1810D-4359 1810D-4373 1810D-4438 1810D-4449 1810D-4462 1810D-4507	10/19/2018 09:41 10/19/2018 09:55 10/19/2018 10:57 10/19/2018 15:03 10/19/2018 15:37 10/19/2018 16:26	68717 Prospect Wy 66944 San Carlos Rd Dhs Country Hills Apartments, 66900 Ironwood Dr 102 Cahuilla Av_AND_West Dr 66180 Santa Rosa Rd
A/C A/C A/C A/C A/C	1810D-4373 1810D-4438 1810D-4449 1810D-4462 1810D-4507	10/19/2018 10:57 10/19/2018 15:03 10/19/2018 15:37	Dhs Country Hills Apartments, 66900 Ironwood Dr 102 Cahuilla Av_AND_West Dr 66180 Santa Rosa Rd
A/C A/C A/C A/C	1810D-4438 1810D-4449 1810D-4462 1810D-4507	10/19/2018 15:03 10/19/2018 15:37	Cahuilla Av_AND_West Dr 66180 Santa Rosa Rd
A/C A/C A/C	1810D-4449 1810D-4462 1810D-4507	10/19/2018 15:37	66180 Santa Rosa Rd
A/C A/C	1810D-4462 1810D-4507		the control of the co
A/C	1810D-4507	10/19/2018 16:26	
and the second of the second o	ere contract the second second		DHS Stater Brothers, 13200 Palm Dr
A/C		10/19/2018 20:14	16105 Carol Dr
A/C	1810D-4600	10/20/2018 09:48	DHS City Yards, 65810 Hacienda Av
A/C	1810D-4601	10/20/2018 09:49	DHS City Yards, 65810 Hacienda Av
A/C	1810D-4620	10/20/2018 12:45	68180 Calle Las Tiendas
A/C	1810D-4642	10/20/2018 14:55	DHS City Yards, 65810 Hacienda Av
A/C	1810D-4672	10/20/2018 17:45	13643 La Mesa Dr
A/C	1810D-4961	10/22/2018 02:34	11115 Pomelo Dr
A/C	1810D-4992	10/22/2018 08:06	66950 Ironwood Dr 221C
A/C	1810D-5002	10/22/2018 08:36	68717 Prospect Wy
A/C	1810D-5011	10/22/2018 09:12	67934 Monterico Rd
A/C	1810D-5012	10/22/2018 09:21	Cactus Dr_AND_West Dr
A/C	1810D-5028	10/22/2018 10:50	13540 Hermano Wy
A/C	1810D-5033	10/22/2018 11:30	66029 Cahuilla Av
A/C	1810D-5034	10/22/2018 11:35	65959 Cahuilla Av
A/C	1810D-5060	10/22/2018 13:15	66116 Buena Vista Av
A/C	1810D-5087	10/22/2018 15:16	• • • • • • • • • • • • • • • • • • • •
A/C	1810D-5150	10/22/2018 19:57	Dhs Palm View Estates, 64550 Pierson Bl
A/C	1810D-5240	10/23/2018 08:06	Cactus Dr AND Desert View Av
A/C	1810D-5323	10/23/2018 12:50	Dhs Verbena Crossing, 66950 Ironwood Dr
A/C	1810D-5331	10/23/2018 13:40	DHS City Yards, 65810 Hacienda Av
A/C	1810D-5333	10/23/2018 13:51	11082 West Dr
A/C	1810D-5590	10/24/2018 15:32	66059 Avenida Ladera
A/C	1810D-5599		Karen Av_AND_Skyborne Dr
A/C	1810D-5605		65945 Cahuilla Av
A/C	1810D-5712	10/25/2018 06:51	13815 Nahum Dr B
A/C	1810D-5732	10/25/2018 08:59	68717 Prospect Wy
A/C	1810D-5741	10/25/2018 09:30	66281 4th St
A/C	1810D-5746	10/25/2018 09:34	66948 Desert View Av
A/C	1810D-5740	10/25/2018 09:48	66140 Buena Vista Av
A/C	1810D-5790	10/25/2018 07:48	13597 Verbena Dr
A/C	1810D-5720	10/25/2018 12:23	Ocotillo Rd_AND_Mesquite Av
A/C	1810D-5835	10/25/2018 15:10	66258 Avenida Ladera
A/C	1810D-5850	10/25/2018 15:10	DHS City Yards, 65810 Hacienda Av
A/C	1810D-5950	10/26/2018 09:02	Mountain View Rd AND Hacienda Av
A/C	1810D-5960	10/26/2018 09:50	66455 Dillon Rd 14
	1810D-5963		the state of the s
A/C	1810D-5986	10/26/2018 10:24 10/26/2018 12:45	6th St_AND_West Dr 66827 Cahuilla Av
A/C	1810D-5986	10/26/2018 12:43	65453 Avenida Dorado
A/C	1810D-5998		
		10/26/2018 13:48	66032 7th St
A/C A/C	1810D-6003	10/26/2018 14:02	66291 Estrella Av
A/C	1810D-6004	10/26/2018 14:21	66413 4th St
NC	1810D-6167	10/27/2018 09:58	DHS City Yards, 65810 Hacienda Av

DESERT HOT SPRINGS POLICE DEPARTMENT

Offense / MO	Case # / Event #	Datetime Occurred	Address
A/C	1810D-6179	10/27/2018 11:01	64068 Franklins St
A/C	1810D-6230	10/27/2018 16:54	Luis Dr_AND_Ironwood Dr
A/C	1810D-6389	10/28/2018 07:44	Palm Dr_AND_Pierson Bl
A/C	1810D-6410	10/28/2018 10:25	Luis Dr_AND_Ironwood Dr
A/C	1810D-6461	10/28/2018 15:40	66170 Acoma Av
A/C	1810D-6562	10/29/2018 06:58	DHS Del Taco, 14290 Palm Dr
A/C	1810D-6591	10/29/2018 09:17	66076 6th St B
A/C	1810D-6621	10/29/2018 11:33	8431 Mount Whitney Av
A/C	1810D-6641	10/29/2018 12:27	65132 Rolling Hills Dr
A/C	1810D-6653	10/29/2018 12:52	13500 Santa Ysabel Dr
A/C	1810D-6668	10/29/2018 14:06	66272 Acoma Av
A/C	1810D-6670	10/29/2018 14:17	DHS City Yards, 65810 Hacienda Av
A/C	1810D-6715	10/29/2018 18:12	14777 Palm Dr 48
A/C	1810D-6848	10/30/2018 08:31	Acoma Av_AND_Cholla Dr
A/C	1810D-6887	10/30/2018 11:43	13845 Hidalgo St
A/C	1810D-6893	10/30/2018 12:10	13450 Cielo Azul Wy
A/C	1810D-6945	10/30/2018 15:30	DHS City Yards, 65810 Hacienda Av
A/C	1810D-6952	10/30/2018 16:04	66559 Acoma Av
A/C	1810D-6981	10/30/2018 18:04	Dhs Animal Clinic, 13120 Palm Dr
A/C	1810D-7089	10/31/2018 08:02	Dhs Palm Drive Estates Trailer Park, 15687 Palm Dr
A/C	1810D-7092	10/31/2018 08:16	Dhs Two Bunch Palms Elementary, 14250 West Dr
A/C	1810D-7096	10/31/2018 08:28	66116 Buena Vista Av B
A/C	1810D-7107	10/31/2018 09:11	66856 Desert View Av
A/C	1810D-7113	10/31/2018 09:43	67965 Ava Ct
A/C	1810D-7140	10/31/2018 11:05	DHS High School, 65850 Pierson Bl
A/C	1810D-7144	10/31/2018 11:15	DHS City Yards, 65810 Hacienda Av
A/C	1810D-7155	10/31/2018 12:06	65760 5th St
A/C	1810D-7167	10/31/2018 13:33	66726 Cahuilla Av
A/C	1810D-7169	10/31/2018 13:38	Dhs Pd, 65950 Pierson Bl
A/C	1810D-7173	10/31/2018 13:52	68175 Calle Azteca
A/C	1810D-7192	10/31/2018 15:25	65849 Cahuilla Av
A/C	1810D-7198	10/31/2018 15:42	67335 Desert View Av
A/C	1810D-7207	10/31/2018 16:01	66281 4th St
A/C	1810D-7209	10/31/2018 16:14	66220 3rd St
A/C	1810D-7230	10/31/2018 17:27	DHS City Yards, 65810 Hacienda Av

CITY OF DESERT HOT SPRINGS

INVOICED (ACTUALS) TO EXHIBIT "A" COMPARISON

Difference (Savings)/Deficit (98,175.86) (39	Cost Estimate 1,523,136.00 14	Invoiced (Actuals) Totals 1,424,960.14 100	4th Quarter 315,561.85 26	3rd Quarter 333,583.57 24	2nd Quarter 413,529.65 33	1st Quarter 342,387.52 2:	AO-17 Retro Charges FY 16/17 19,897.55	FY 2017/2018	SAFETY NON- STAFFING STA
(39,720.71)	146,296.00	106,575.29	26,925.63	25,201.04	32,052.14	22,396.48			NON-SAFETY STAFFING
	744,382.00	744,382.00	186,095.50	186,095.50	186,095.50	186,095.50			SUPPORT
	25,331.00	25,331.00	6,332.75	6,332.75	6,332.75	6,332.75			FIRE ENGINE USE AGREE
(50,793.00)	(572,103.00)	(622,896.00)	(193,818.75)	(143,025.75)	(143,025.75)	(143,025.75)	1		TAX
21,269.64	24,335.00	45,604.64	8,026.35	10,556.81	4,564.02	22,457.46			DIRECT
(13,366.35)		(13,366.35)		(3,458.73)		(5,993.68)	,		AMR TRANSPORT COSTS REIMB.
(116,626.93)	2,463,480.00	2,346,853.07	539,483.35	561,769.67	656,477.93	575,755.77	19,897.55		WITHOUT TAX CREDIT

CAL FIRE/Riverside County Fire Department

Emergency Incident Statistics



Shawn C. Newman

Fire Chief

10/31/2018

Report Provided By: Riverside County Fire Department

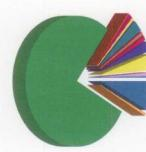
Communications and Technology Division

GIS Section

Please refer to Map and Incident by Battalion, Station, Jurisdiction

*Incidents are shown based on the primary response area for the incident location. This does not represent total response times for all units only the first unit in. Incidents Reported for the month of October, 2018 and Desert Hot Springs City And Both (Code 2, Alpha, Omega, Code 3, Charlie, Delta, Bravo, Echo)

Incidents Reported for the month of October, 2018 and Desert Hot Springs City And Both (Code 2, Alpha, Omega, Code 3, Charlie, Delta, Bravo, Echological Code 2, Alpha, Omega, Code 3, Charlie, Delta, Bravo, Echological Code 2, Alpha, Omega, Code 3, Charlie, Delta, Bravo, Echological Code 2, Alpha, Omega, Code 3, Charlie, Delta, Bravo, Echological Code 2, Alpha, Omega, Code 3, Charlie, Delta, Bravo, Echological Code 2, Alpha, Omega, Code 3, Charlie, Delta, Bravo, Echological Code 2, Alpha, Omega, Code 3, Charlie, Delta, Bravo, Echological Code 2, Alpha, Omega, Code 3, Charlie, Delta, Bravo, Echological Code 2, Alpha, Omega, Code 3, Charlie, Delta, Bravo, Echological Code 2, Alpha, Omega, Code 3, Charlie, Delta, Bravo, Echological Code 2, Alpha, Omega, Code 3, Charlie, Delta, Bravo, Echological Code 2, Alpha, Code 3, Charlie, Delta, Bravo, Echological Code 2, Alpha, Code 3, Charlie, Delta, Bravo, Echological Code 2, Alpha, Code 3, Charlie, Delta, Bravo, Echological Code 3, Charlie, Delta, Charlie, C



Other Misc

Public Service Assist

Res Fire

0.5% 3.2% 0.5% 0.3% 1.1%

Other Fire

Multi-Fam Dwelling Fire

Rescue
Ringing Alarm
Standby
Traffic Collision

4 0 to 0 4

0.8%

Vehicle Fire
 Wildland Fire

380 100.0%

295

False Alarm Haz Mat Medical

Multi-Fam Dwelling Fire Other Fire Other Misc Public Service Assist

Res Fire Rescue

Ringing Alarm
Standby
Traffic Collision
Vehicle Fire
Wildland Fire

Incident Total:

Average Enroute to Onscene Time*

Enroute Time = When a unit has been acknowledged as responding. Onscene Time = When a unit has been acknowledge as being on scene. For any other statistic outside Enroute to Onscene please contact the IT Help Desk at 951-940-6900

+5 Minutes	
+10	
Minutes	

+20 Minutes

Average

% 0 to 5 min

380

104

5

1224

4.6

66.8%

<5 Minutes

254

124

10

*CODE 3 and CODE 2 incidents are included in the total count of incidents and the average Enroute to Onscene Time.

Incidents by Battalion, Station and Jurisdiction

				10		
Battalion Total		Station 37 Desert Hot Springs		Station 36 North Palm Springs		
	Station Total	Desert Hot Springs	Station Total	Desert Hot Springs		
27	25	25	2	2	False Alarm	
	2	2	-	_	Haz Mat	
295	286	286	9	9	Haz Mat Medical Multi-Fa	
	1	_	0	0	Multi-Fa m	
	4	4	0	0	Other	
2	2	2	0	0	Other Misc	
12	12	12	0	0	Public Service	ı
	2	2	0	0	Res Fire	
	1	1	0	0	Rescue	
	သ	ω	1	_	Ringing Alarm	
10	9	9	1	_	Standby	
15	9	9	6	6	Traffic Collisio	ı
	ω	w	0	0	Vehicle Fire	
	1	_	0	0	Wildlan d Fire	
380	360	360	20	20	Total	

Last Updated 10/31/2018 :

*Incidents are shown based on the primary response area for the incident location. This does not represent total response times for all units only the first unit in.

Desert Hot Springs

	Last
Children of the Control of the Contr	Updated
	10/3
	1/2018
	œ

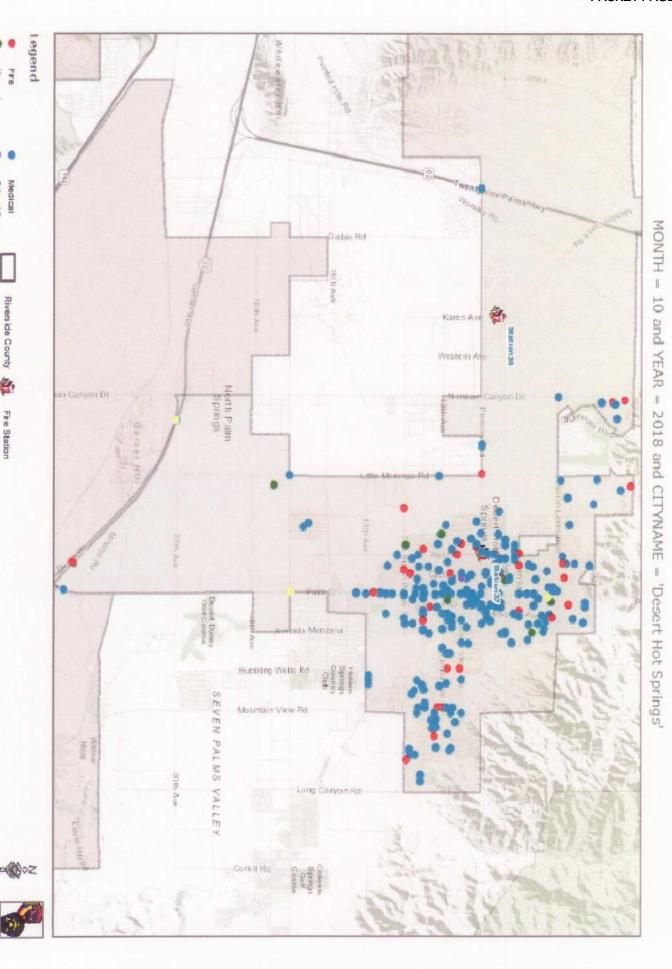
*Incidents are shown based on the primary response area for the incident location. This does not represent total response times for all units only the first unit in.

ယ	15	10		4	_	2	12	2	4	-	295	з	27
Fire	Ilisio	Co		Alarm			Service	Misc	Fire	m			Alarm
Vehic	Traffic	~	g Standb	Ringing	Rescue	Res Fire	Public	Other	Other	Multi-Fa	Medical	Haz Mat	False

in
-
te
0/31

=
Cid
en
S
are
S
10
3
ba
se
0
7
he
pr
m
yng
ē
spo
50
Ö
are
en en
of of
=
=
icid
er
=
300
0
0
cation. This
cation. This do
cation. This d
cation. This does
cation. This does not represent t
cation. This does not represent total res
cation. This does not represent total respon
cation. This does not represent total respons
cation. This does not represent total response
cation. This does not represent total response time
cation. This does not represent total response times
cation. This does not represent total response times for
cation. This does not represent total response times for all
cation. This does not represent total response times for all ur
cation. This does not represent total response times for all units
cation. This does not represent total response times for all units or
cation. This does not represent total response times for all units only
cation. This does not represent total response times for all units only
cation. This does not represent total response times for all units only the fire
cation. This does not represent total response times for all units only the first
cation. This does not represent total response times for all units only the first unit
cation. This does not represent total response times for all units only the first

	MANUEL PEREZ	Grand Total
False Alarm	27	27
Haz Mat	ω	3
Medical	295	295
Multi-Fam Dwelling Fire	_	
Other Fire	4	4
Other Misc	2	2
Public Service Assist	12	12
Res Fire	2	2
Rescue	_	
Ringing Alarm	4	4
Standby	10	10
Traffic Collision	15	15
Vehicle Fire	သ	w
Wildland Fire	1	
otal	380	380



Page 6 of 6

Riverside County Fire GIS

Last Updated 10/31/2018

*Incidents are shown based on the primary response area for the incident location. This does not represent total response times for all units only the first unit in.

Haz Mat

Hazar d

Other Misc

MONTHLY REPORT OF OFFENSES KNOWN TO THE POLICE: RETURN A

1-720 PACKET PAGE 21 OMB No. 1110-0001 Expires 07-31-16

This report is authorized by law Title 28, Section 534, U.S. Code. Your cooperation in completing this form will assist the FBI, in compiling timely, comprehensive, and accurate data. Please submit this form monthly,

by the seventh day after the close of the month, and any questions to the FBI, Criminal Justice Information Services Division, Attention: Uniform Crime Reports/Module E-3, 1000 Custer Hollow Road, Clarksburg, West Virginia, 26306; telephone 304-625-4830, facsimile 304-625-3566. Under the Paperwork Reduction Act, you are not required to complete this form unless it contains a valid OMB control number. The form takes approximately 10 minutes to complete. Instructions for preparing the form

1 Classification of Offenses		2 Offenses Reported or Known to Police	3 Unfounded, i.e., False or Baseless Complaints	4 Number of Actual Offenses	5 Total Offenses Cleared by Arrest or Exceptional Means	6 Number of Clearances Involving Only Persons Under 18 Years of Age
CRIMINAL HOMICIDE						
a. Murder and Non-negligent Homicide	11					
b. Manslaughter by Negligence	12					
2. RAPE TOTAL	20	1		1		
a. Rape	21	Î		î		
b. Attempt to Commit Rape	22	-				
Historical Rape (See instruction #15 below)	-	7				
3. ROBBERY TOTAL	30	4		4	2	
a. Firearm	31	i		i	-	
b. Knife or Cutting Instrument	32					
c. Other Dangerous Weapon	33	2		2	2	
d. Strong-Arm (Hands, Fists, Feet, etc.)	34	1		1		
4. ASSAULT TOTAL	40	18		18	9	
a. Firearm	41	3		3	3	
 Knife or Cutting Instrument 	42	1		1		
c. Other Dangerous Weapon	43	1		1		
d. Strong-Arm (Hands, Fists, Feet, etc.)	44	10		10	5	
e. Other Assaults - Simple	45	3		3	1	
5. BURGLARY TOTAL	50	18		18	1	
a. Forcible Entry	51	11		11	1	
b. Unlawful Entry - No Force	52	6		6		
c. Attempted Forcible Entry	53	1		1		
6. LARCENY - THEFT TOTAL	60	16		16	2	
7. MOTOR VEHICLE THEFT TOTAL	70	12		12		
a. Autos	71	11		11		
b. Trucks and Buses	72					
c. Other Vehicles	73	1		1		
GRAND TOTAL	77	69		69	14	

· /]	No Supplementary Homicide Report Submitted.	No Persons Under 18 Arrested.
]	No Supplement to Return A Submitted.	[] No Persons 18 or Over Arrested.
W	No Law Enforcement Officers Killed or Assaulted.	No Arson Offenses Occurred.
1	No Violent Crimes Against Seniors.	[] No Domestic Violence-Related Cal

DESERT HOT SPRINGS PD 65950 PIERSON BLVD. **DESERT HOT SPRINGS, CA 92240**

Agency and State

No Hate Crimes.

CA0330600

Agency ID

26,200

Population

Month and Year of Report: 10/18

Signature

Virginia Alvarez

[No Anti-Reproduction Rights Crimes.

Chief

Report Prepared by

Dale Mondary

APDC (Rev. 04/28/15) Print D: **ITEM 7.**

PROPERTY STOLEN BY CLASSIFICATION

	CLASSIFICATION		ACTUAL OFFENSES (Column 4, Return A)	VALUE OF PROPERTY STOLEN
1.	Murder/Nonnegligent Manslaughter	12		
2.	Rape (Total)	20	1	
3.	Robbery			
(a) Highway (Streets, Alleys, etc.)	31		
(b) Commercial House (Except c, d, f)	32		
(c) Gas or Service Station	33		
(d) Convenience Store	34	1	\$500
(e) Residence (Anywhere on the Premises)	35	2	\$ 0
(f) Bank	36		
(g) Miscellaneous	37	1	\$ 0
	TOTAL ROBBERY	30	4	\$500
4.	Assault (Not Applicable)			
5.	Burglary - Breaking or Entering			
((a) Residence (Dwelling)			
	(1) Night (6 P.M 6 A.M.)	51	2	\$1,325
	(2) Day (6 A.M 6 P.M.)	52	8	\$57,440
	(3) Unknown	53	4	\$5,257
((b) Non-Residence (Store, Office, etc.)			
	(1) Night (6 P.M 6 A.M.)	54		
-	(2) Day (6 A.M 6 P.M.)	55	2	\$3,095
	(3) Unknown	56	2	\$657
	TOTAL BURGLARY	50	18	\$67,774
6	Larceny - Theft (Except Motor Vehicle Theft)	20	10	507,774
			7	\$8,781
	(a) Over \$400	64		
	(c) \$50 to \$199	61	<u>5</u>	\$1,251 \$301
	d) Under \$50	62	<u> </u>	\$301
	TOTAL LARCENY (Same as Item 6X)	63	16	\$10,333
7.	Motor Vehicle Theft (Include Alleged Joy Ride)	F 60	12	\$107,500
	GRAND TOTAL - All Items	70	12	\$186,107
		77		\$180,107
	ional Analysis of Larceny and Motor Vehicle Theft (6X and 7X)			
X. 1	Nature of Larcenies Under Item 6			
	a) Pocket-Picking	81		
	b) Purse-Snatching	82		***
	(c) Shoplifting (d) From Motor Vehicles (Except e)	83	1	\$200
		84	8	\$6,853
	e) Motor Vehicle Parts and Accessories f) Bicycles	85		
		86	4	\$2,600
	g) From Buildings (Except c and h) h) From Any Coin-Operated Machine (Parking Meters, etc.)	87	т	\$2,000
	i) All Other	88	3	\$680
	TOTAL LARCENIES (Same as Item 6)	89	16	\$10,333
v		└ 80	10	\$10,333
	Aotor Vehicles Recovered			
	a) Stolen Locally and Recovered Locally	91	4	
	b) Stolen Locally and Recovered by Other Jurisdictions (a) Tatal Locally Stelen Meter Wahisles Recovered	92	2	
	c) Total Locally Stolen Motor Vehicles Recovered	90	6	
(d) Stolen Out of Town, Recovered Locally	93	8	

PROPERTY BY TYPE AND VALUE

	Type of Property		Value of Property Stolen and Recovered In Your Jurisdiction					
			Stolen	Recovered				
(A)	Currency, Notes, etc.	01	\$2,830					
(B)	Jewelry and Precious Metals	02	\$50,900					
(C)	Clothing and Furs	03						
(D)	Locally Stolen Motor Vehicles	04	\$107,000	\$78,500				
(E)	Office Equipment	05	\$5,000					
(F)	Televisions, Radios, Stereos, etc.	06	\$4,616					
(G)	Firearms	07	\$3,070					
(H)	Household Goods	08	\$2,730	\$60				
(I)	Consumable Goods	09						
(J)	Livestock	10						
(K)	Miscellaneous	11	\$9,961	\$2,135				
	TOTAL	00	\$186,107	\$80,695				

NOTE: Total of column (2) should agree with grand total (DATA ENTRY 77) shown on page 2. In column (3) include all property recovered even though stolen in prior months. The above is an accounting for only that property stolen in your jurisdiction. This will include property recovered for you by other jurisdictions but not property you recover for them.

DESERT HOT SPRINGS PD 65950 PIERSON BLVD. **DESERT HOT SPRINGS, CA 92240**

Agency and State

CA0330600

Agency ID

26,200

Population

Month and Year of Report: 10/18

Signature


Virginia Alvarez Report Prepared by

Dale Mondary Chief

APDC (Rev. 11/03/08) Print Date: 1/1/1 TEM 7.

DESERT HOT SPRINGS POLICE DEPARTMENT 2018 CRIME STATISTICS REPORT

Crimes	January 2018	February 2018	March 2018	April 2018	May 2018	June 2018	July 2018	August 2018	September 2018	October 2018	November 2018	December 2018	Totals 2018
Criminal Homicide													
a. Homicide & Non-negligent	0	1	0	0	0	0	0	0	0	0			1
b. Manslaughter	0	0	0	0	0	0	0	0	0	0			0
Rape		AUCTUAL											
a. Rape	5	1	2	1	5	0	1	1	1	1			18
b. Attempts to Commit Rape	0	0	0	1	0	0	0	0	0	0			1
Robbery													
a. Firearm	2	0	2	2	4	1	1	3	0	1			16
b. Knife or Cutting Instrument	0	0	0	0		0	1	1	0	0			2
c. Other Dangerous Weapon	1	1	3	0	1	0	0	0	0	2			8
d. Strong-Arm (Hands,Fists,Feet,etc.)	3	0	5	3	2	2	0	1	3	1			20
Assault													
a. Firearm	3		5	1	11	6	2	6	1	3			38
b. Knife or Cutting Instrument	2	1	0	1	1	0	0	4	0	1			10
c. Other Dangerous Weapon	6	1	6	2	1	1	8	4	2	1			32
d. Strong-Arm (Hands,Fists,Feet,etc.)	9	11	6	7	12	15	16	19	9	10			114
e. Other Assaults - Simple	7	16	6	8	9	12	12	3	11	3			87
Burglary													
a. Forcible Entry	15	9	17	13	12	12	16	19	15	11			139
b. Unlawful Entry - No Force	9	1	4	6	7	4	14	11	10	6			72
c. Attempted Forcible Entry	1	1	0	2	1	2	2	1	1	1			12
Larceny - Theft	11	9	9	12	28	19	15	20	10	16			149
Motor Vehicle Theft							RAPE I						
a. Autos	12	2	17	10	12	7	15	6-	14	11			106
b. Trucks and Buses	1	2	1	1	1	2	1	4	1	0			14
c. Other Vehicles	1	5	0	1	1	0	2	1	0	1			12
2018 Totals	88	61	83	71	108	83	106	104	78	69	0	0	851
2017 Totals	87	76	123	140	112	105	123	76	88	103	78	97	1208



DESERT HOT SPRINGS POLICE DEPARTMENT PATROL STATISTICS - 2018

	JAN.	FEB.	MAR.	APR.	MAY	JUNE	JULY	AUG.	SEPT.	OCT.	NOV.	DEC.	ANNUAL
EVENTS:													
Calls for Service	1887	1621	1776	1920	2067	2108	2166	1958	1716	1771			18990
Officer Initiated	n/a	n/a	n/a	n/a	n/a	n/a	n/a	N/A	n/a	N/A			0
TOTAL	1887	1621	1776	1920	2067	2108	2166	1958	1716	1771	0	0	18990
EVENT TYPES:													
Traffic Stops	281	174	274	282	291	365	324	358	173	182			2704
Bus/Bulding Checks	393	360	363	439	478	567	647	546	565	479			4837
Vehicle Checks	146	127	127	123	147	129	127	157	129	111			1323
Pedestrian Checks	257	237	313	311	320	289	320	268	274	253			2842
TOTAL	1077	898	1077	1155	1236	1350	1418	1329	1141	1025	0	0	11706
OFFICER REPORTS:													
Accident	40	46	54	47	49	57	40	59	50	44			486
Arrests	108	87	98	98	101	116	112	144	93	77			1034
Criminal	122	110	145	128	174	144	132	152	122	114			1343
Non-Criminal	135	149	151	128	133	141	129	143	106	128			1343
TOTAL	405	392	448	401	457	458	413	498	371	363	0	0	4206
ADDECTS:													
ARRESTS:	17	17	11	15	8	9	10	12	45	4			440
Drug Arrests	42	47	38	46	44	41	46	58	15 37	37			118
Felony	39	36	32	41	29	49	32	44	27	6			436
Misdemeanor Warrant Arrests	2	1	0	0	29	0	0	0	0	0			335
TOTAL	100	101	81	102	83	99	88		79		0	0	004
TOTAL	100	101	01	102	03	99	00	114	79	47	0	0	894
CITATIONS:		House !											
Misdemeanor	19	22	19	20	21	35	14	23	16	9			198
Moving	73	71	29	104	80	101	155	163	72	99			947
Muni-Codes	0	0	0	2	4	0	0	4	0	0			10
DHSMC 131.27/Curfew	0	0	0	0	0	0	0	0	0	0			0
RCO 9.12.030a/Truant	0	4	5	0	0	0	0	0	0	0			9
TOTAL	92	97	53	126	105	136	169	190	88	108	0	0	1164
Field Interrogations:	7	3	11	9	7	22	3	6	0	37			105
i icia interrogations.		3	- 11	9		22	3	0	U	3/			105