
## **BOUNDARY MAP**

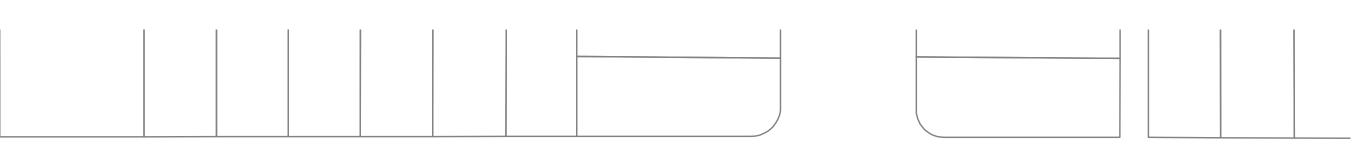
SPECIAL PUBLIC SAFETY TAX AREA ZONE 26 (GOLDEN STAR INVESTMENT PROPERTIES LLC) CITY OF DESERT HOT SPRINGS



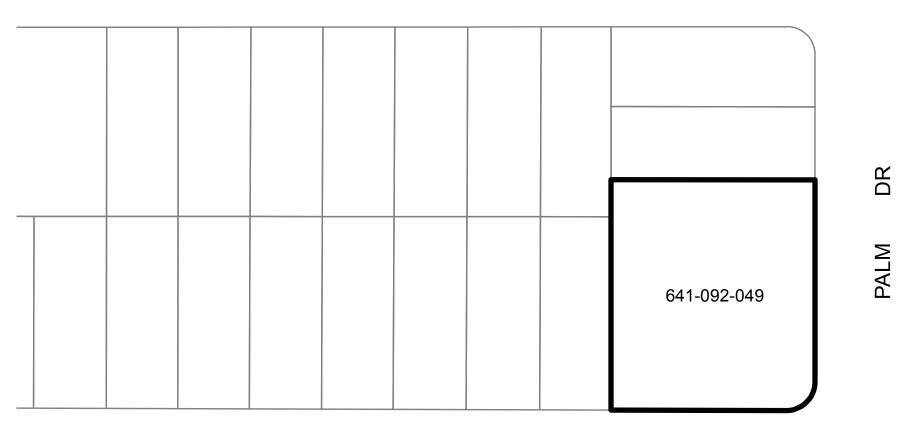
ZONE 26 BOUNDARY

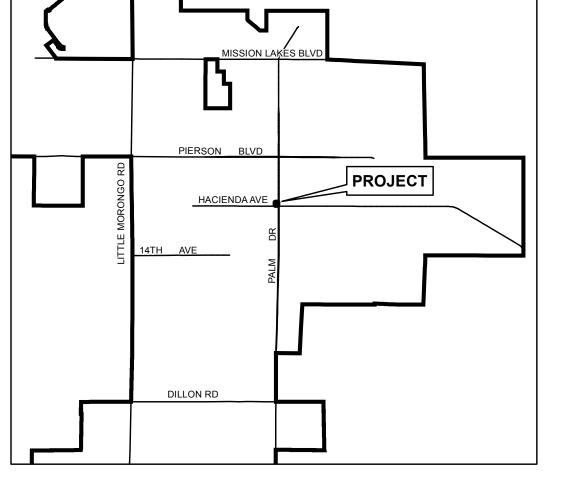
PARCEL LINES

XXX-XXX-XXX ASSESSOR PARCEL NUMBER

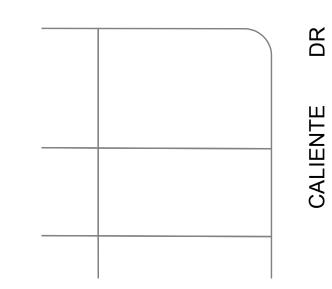


GRANADA









## VICINITY MAP



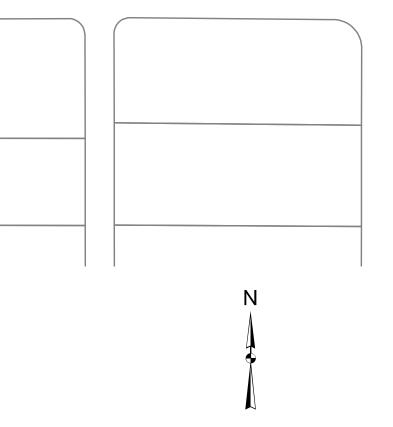
THIS BOUNDARY MAP CORRECTLY SHOWS THE BOUNDARIES OF ZONE 26 (GOLD STAR INVESTMENT PROPERTIES LLC). FOR DETAILS CONCERNING THE LINES AND DIMENSIONS OF LOTS OR PARCELS REFER TO THE COUNTY ASSESSOR'S MAPS FOR FISCAL YEAR 2016-2017.

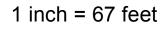
## COUNTY OF RIVERSIDE, STATE OF CALIFORNIA

## SE<sup>4</sup> OF NW<sup>4</sup>, SEC. 31, T.2S., R.5E.

DA AVE

HACIENDA AVE





W.O. 17-0179